Breakwater Drive Improvements

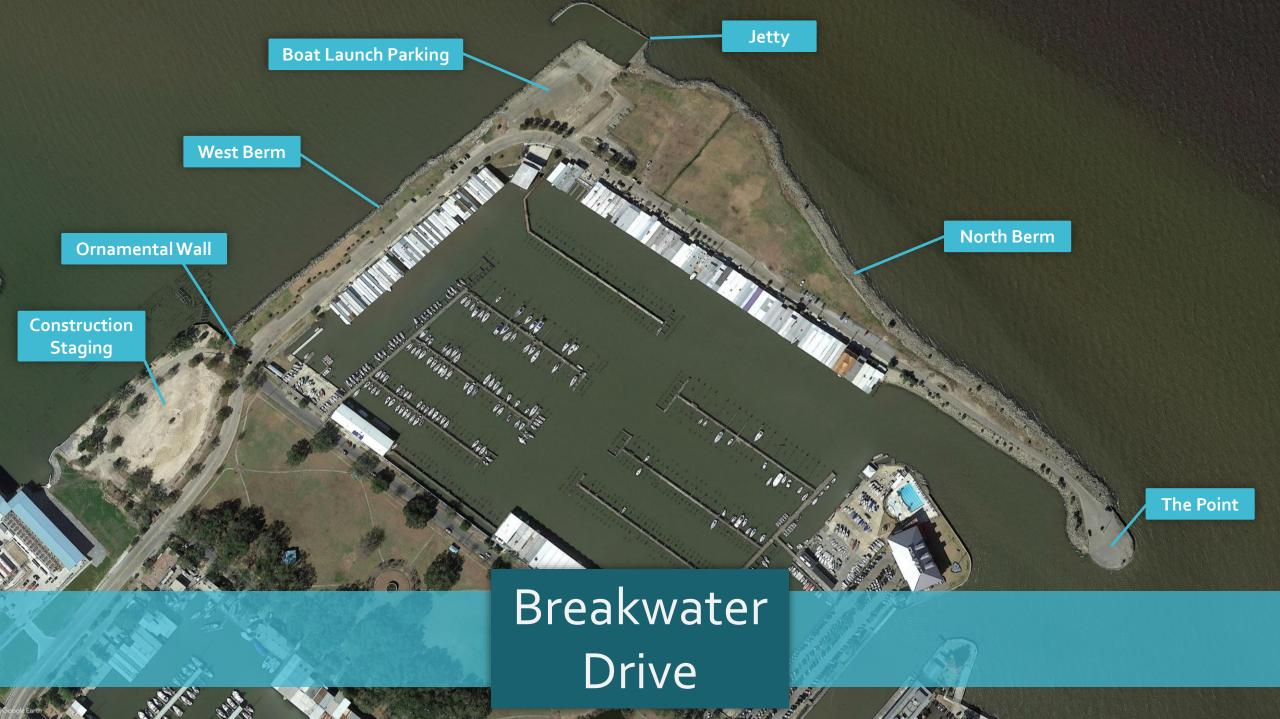
THE STREET WE

City of New Orleans

Google Earth



652 Papworth Avenue Metairie, Louisiana 70005 504-322-2783 www.ascellc.com



Project Scope

• West Berm

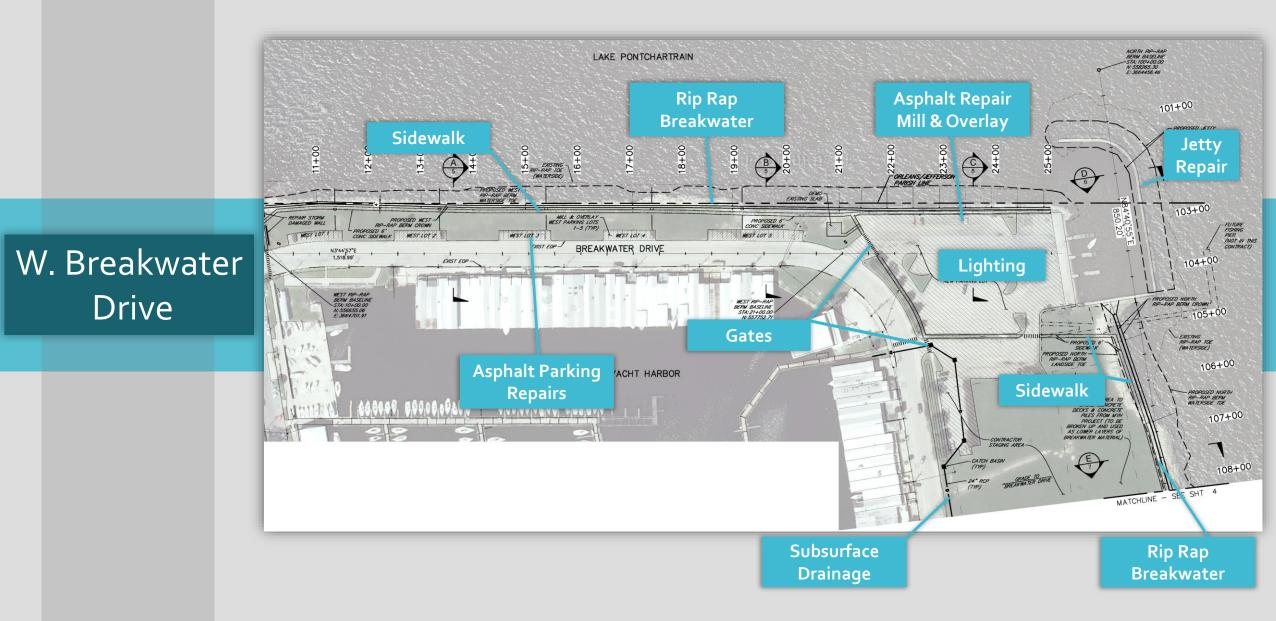
- Rip Rap Cap (Existing Berm) to 7' Elevation
- Rip Rap Cap & Slurry Topping (Along Launch Parking)
- 6' Wide Concrete Walkway

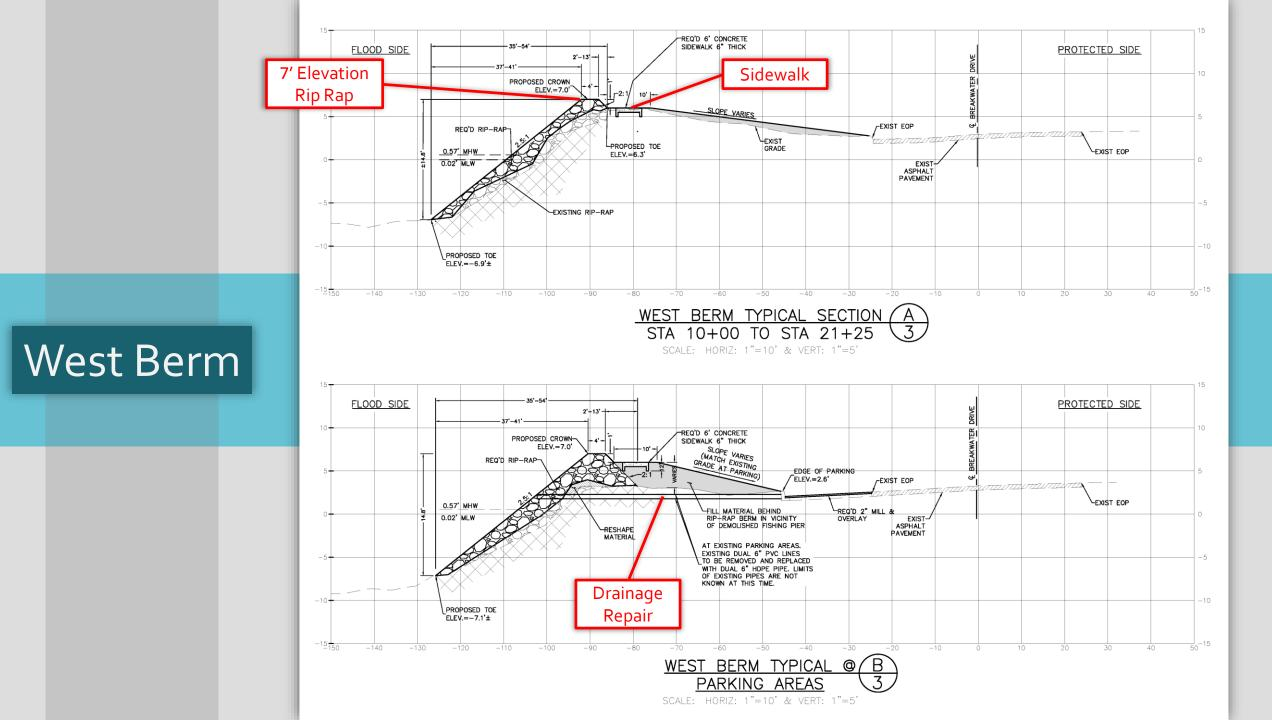
West Parking Areas

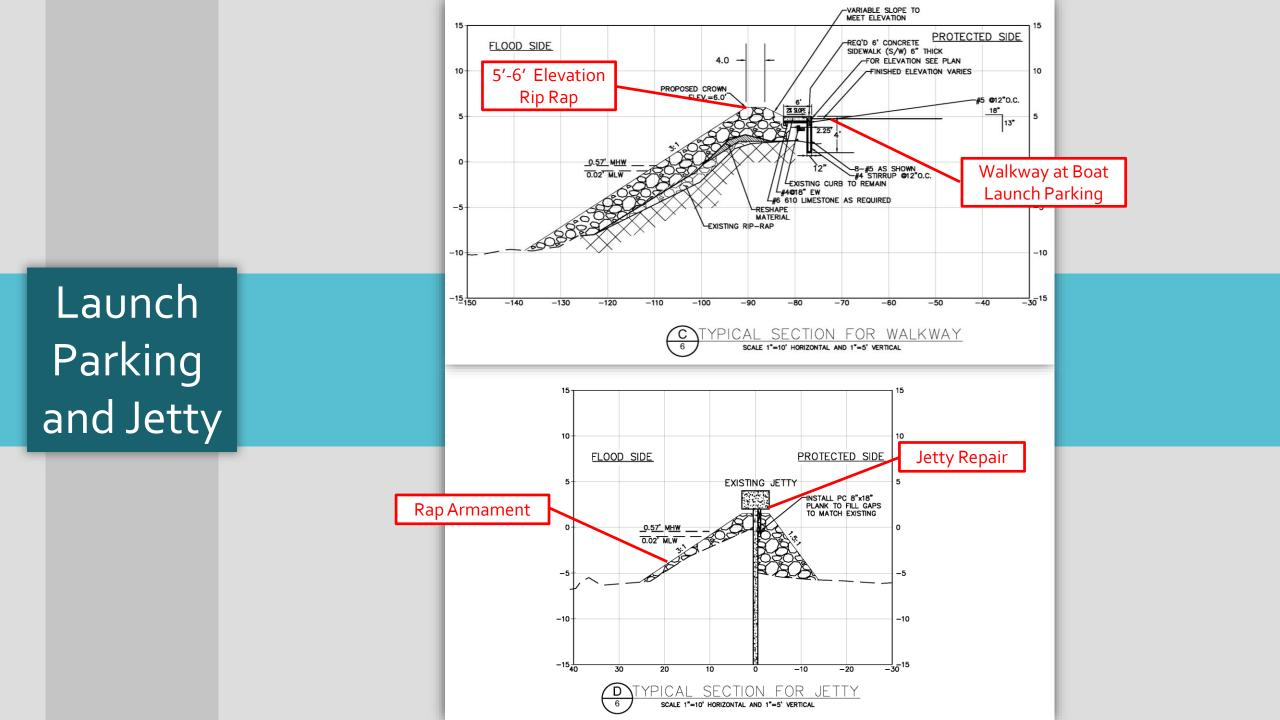
• Drainage Repairs

Boat Launch Parking

- Base Repairs & Asphalt Overlay
- New Lighting, Security Gates, Facility Signage





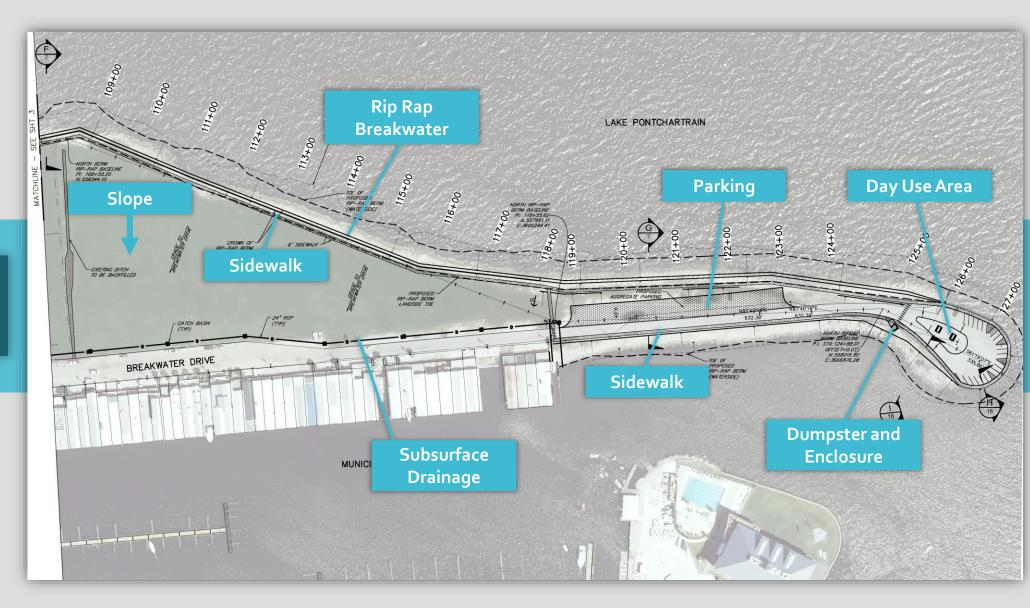


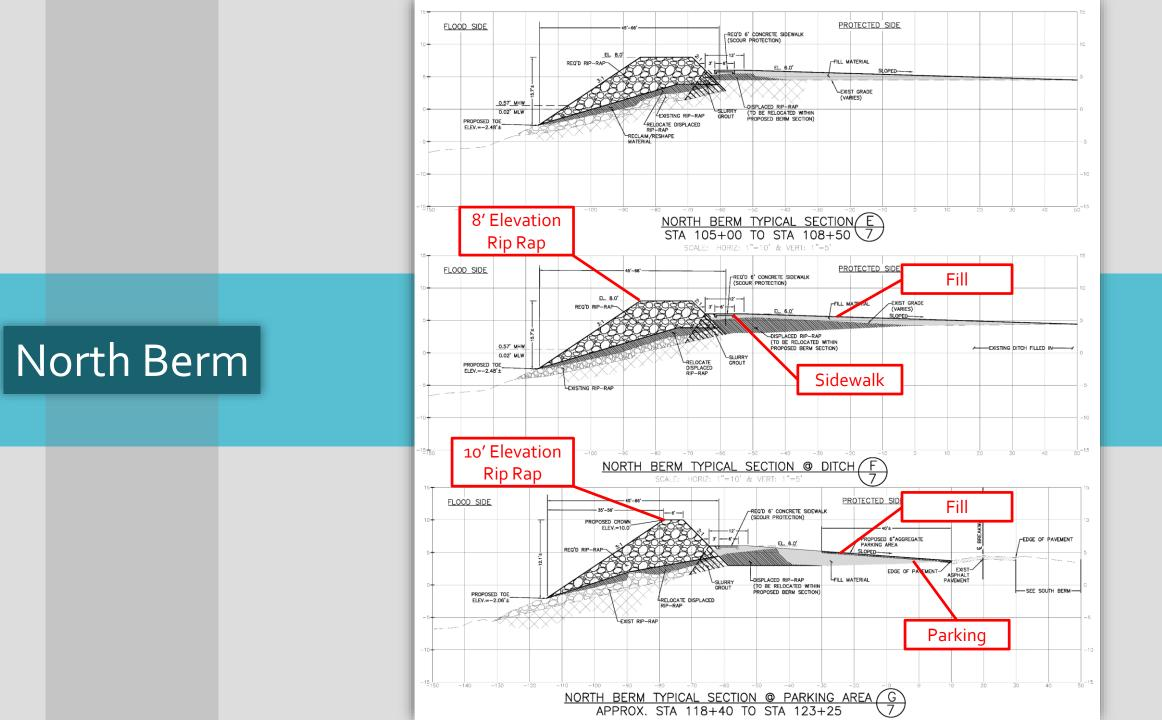
Project Scope

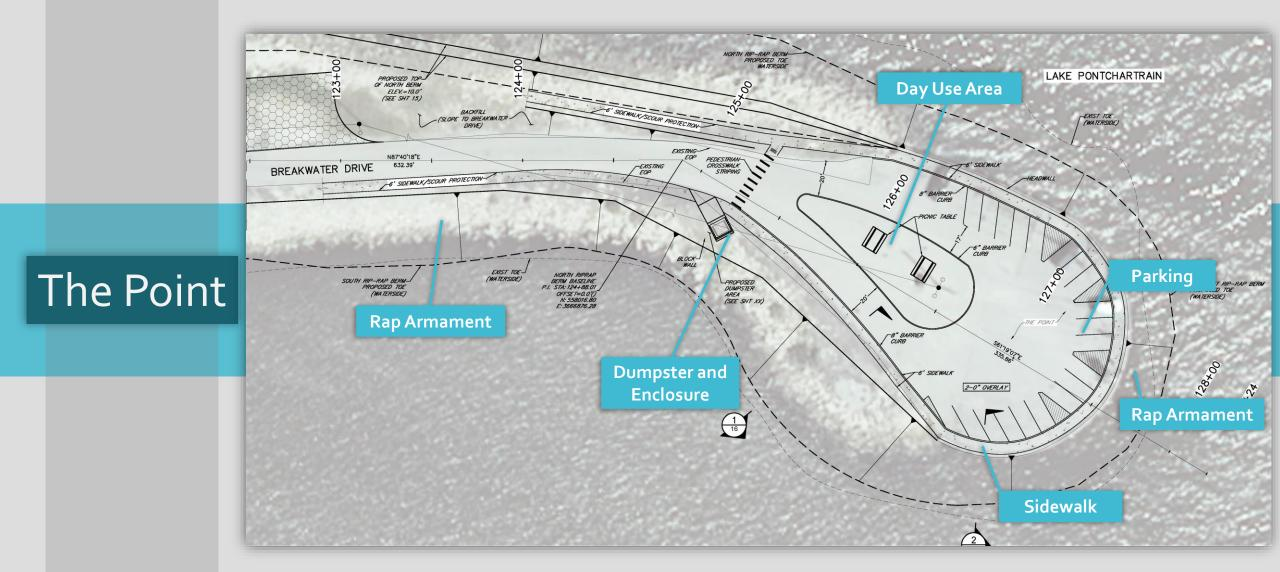
North Berm

- Rip Rap Install 8' to 10' Elevation
- Additional Fill & Sidewalk Along Breakwater
- The Point
 - Parking and Day Use Area
 - 6' Wide Concrete Walkway
 - Facility Signage
- Subsurface Drainage
 - Inlet Basins, Drain Pipe & Outfall (Greenspace to Point)

N. Breakwater Drive







Project Schedule

